





# The Coudenberg Heritage Building Information System

Roland Billen, 18/06/2020

#### TOC



- 1. Geomatics Unit
- 2. Coudenberg Heritage Building IS Phase 1
  - Project description
  - Global approach
  - User requirement analysis
  - Conceptual design level
  - Design and implementation level
  - Usability evaluation
- 3. Perspectives Phase 2
- 4. Conclusions

http://geomatics.ulg.ac.be

Faculty of Sciences / Dept. Geography /

~ 20 staff members



#### **Geomatics Unit**


The Geomatics Unit brings together researchers and teachers in the field of geomatics. It is part of the Department of Geography (Faculty of Sciences) at the University of Liege. The Unit enjoys strong international recognition. It also plays an important role with Belgian institutions and professionals in the field

#### Research fields





Remote Sensing and





3D Terrestrial Data

#### **Projects**









Coudenberg SIA3D

**EORégions Sciences** 



#### News



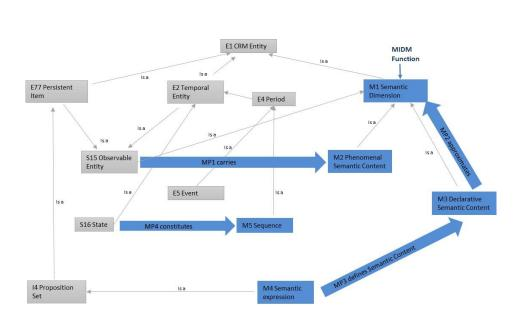
#### **Twitter**



Contact us Address Campus ULg Sart-Tilman



10 years of interaction with archaeologists




**MIDM** 



**Germiny – Smart Point Cloud** 



Jehay 4D










#### www.terramosana.org





#### e-thesaurus – médiation holographique 3D – Pierre Hallot



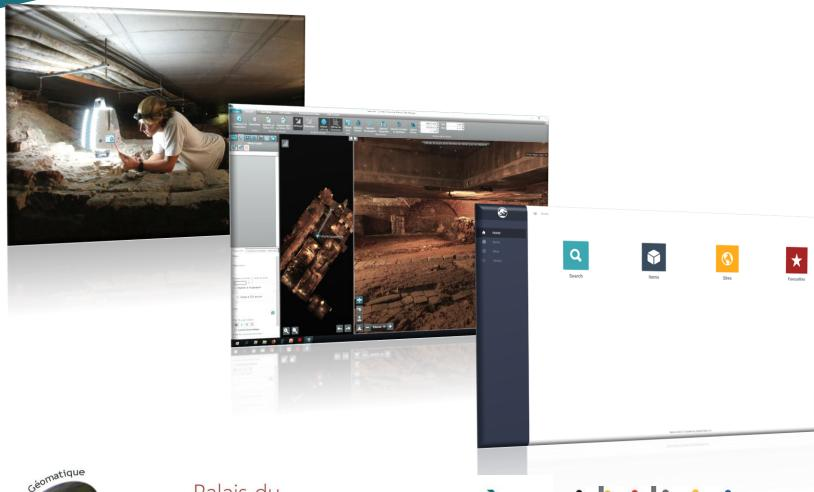




#### Coudenberg HeBIS

#### - Phase 1













#### Coudenberg



#### www.coudenberg.brussels

The Coudenberg archaeological site presents the remains of the palace of the Dukes of Brabant, destroyed by a fire in 1731 during the reign of Marie-Elisabeth of Austria, the Governess of the Netherlands





#### Call for tender



- COUD 2017-01
  - Get an accurate 3D model of the site
  - Manage archeological information in an Archeological Information System (AIS)
  - Link between the 3D model and the AIS

Exiguous spaces / dark places



heterogeneous set of data









**Duration** 



5 months June 18 – Oct. 18

#### Phase 1

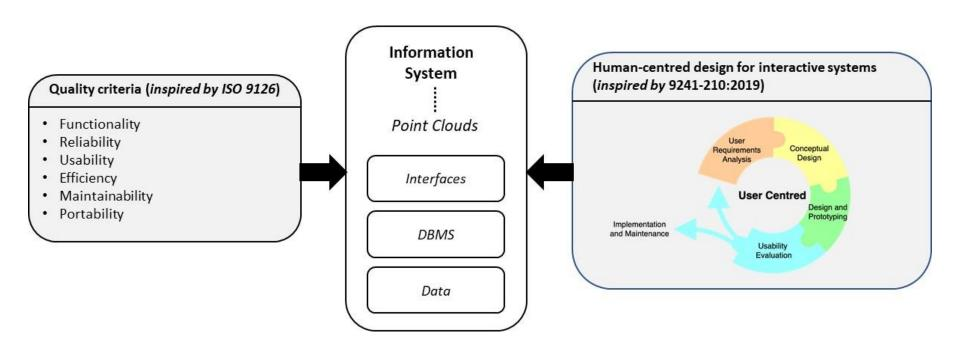




#### **Global Approach**



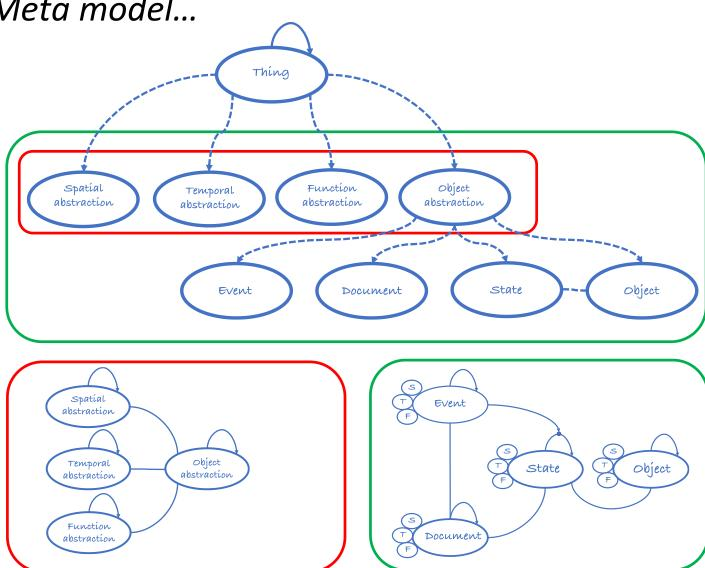
A methodology...



#### **Global Approach**

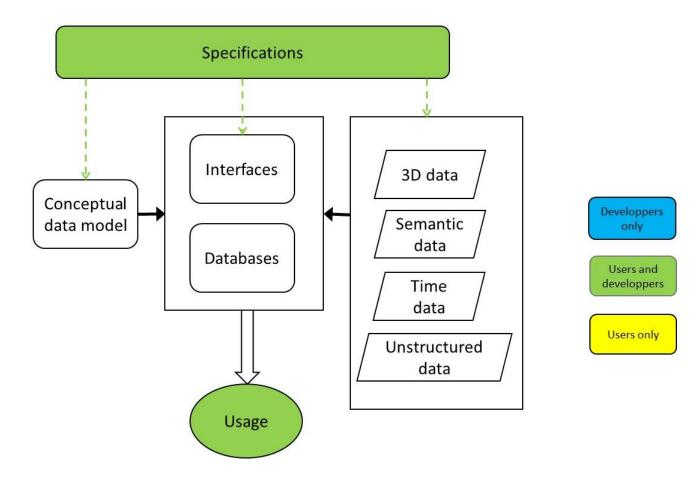


A Meta model...



## User requirements Analysis

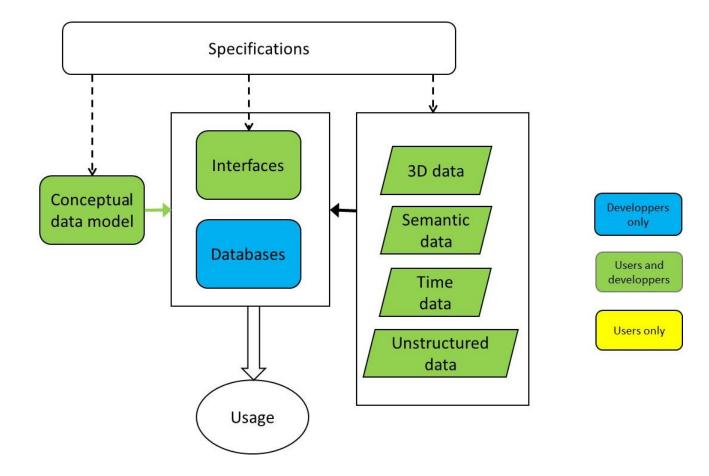




→ Detailed specifications (functionalities and data)

## Conceptual design level

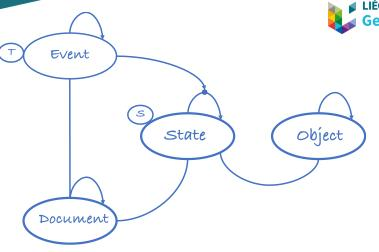


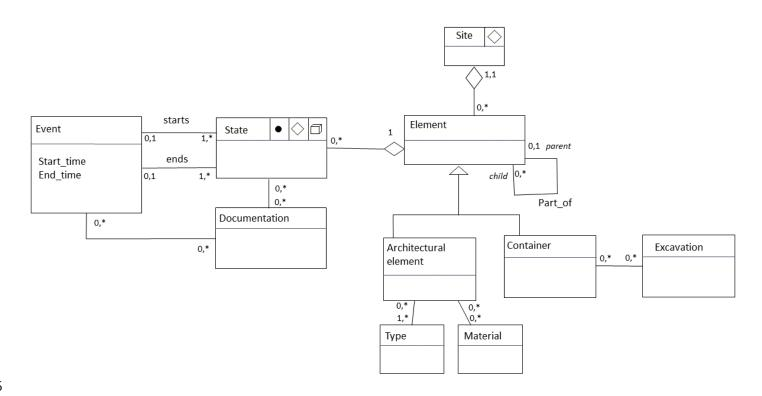


## Conceptual design level

#### LIÈGE université Geomatics

#### Conceptual Data Model

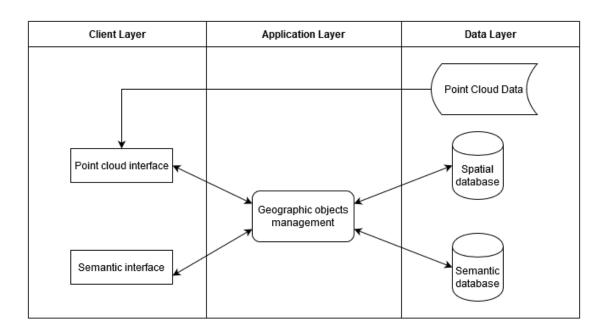


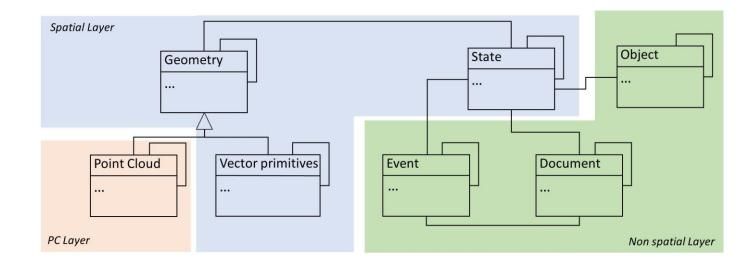


### Conceptual design level

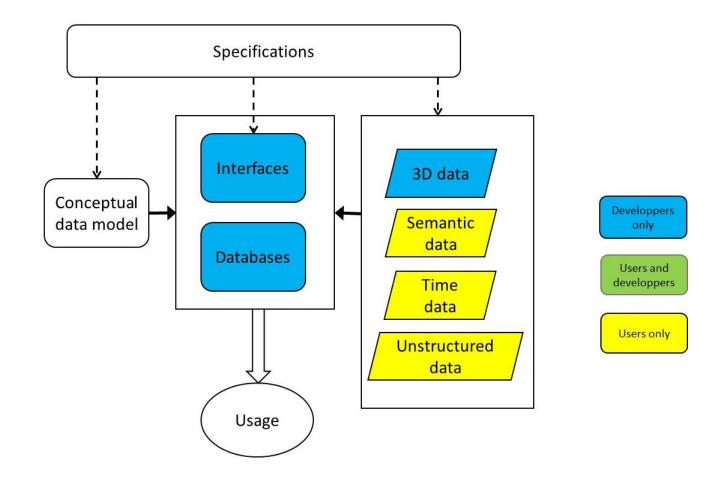


### Information System Structure



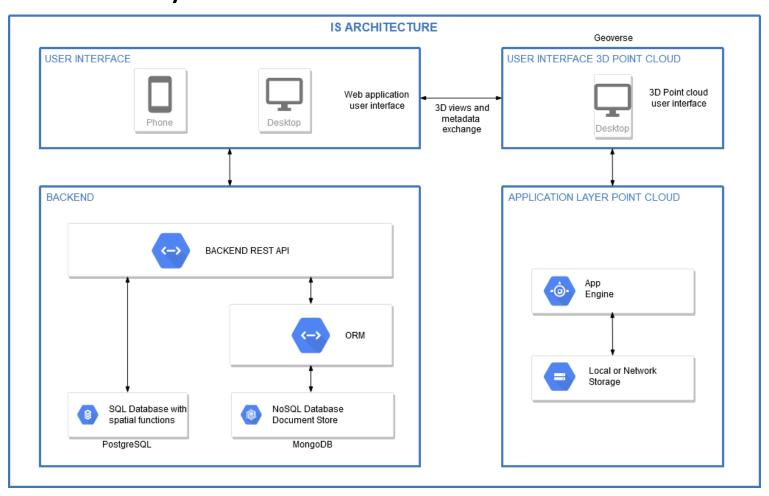








#### Information System Architecture





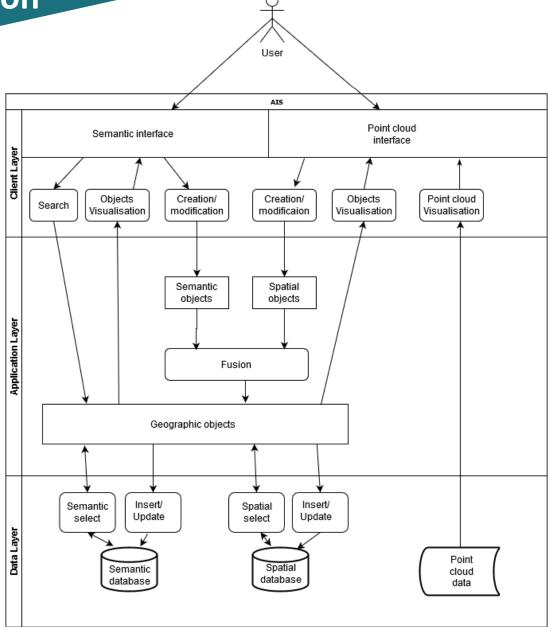
Linking 3D models and DBs

#### A) Geoverse2PostGIS Geometries XML file with IDs insertion **PostGIS** and geometries API geoverse" B) PostGIS2Geoverse NoSQL semantic IDs and semantic database attributes XML file with geometries and semantic attributes **PostGIS** 3D objects

API

selection








#### Data acquistion


 24 315 758 526 points / 12000 photos / 17 stations / 110 scans (25 min/scan)

• 34 man-day (acquisition)



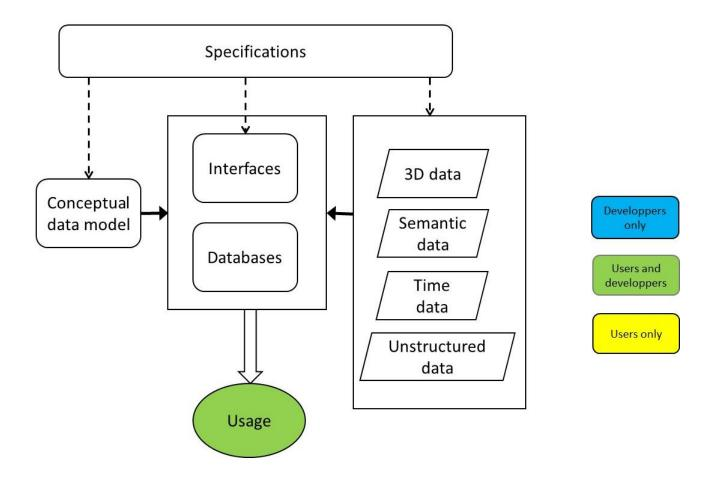
LIÈGE université
Geomatics

Data acquistion





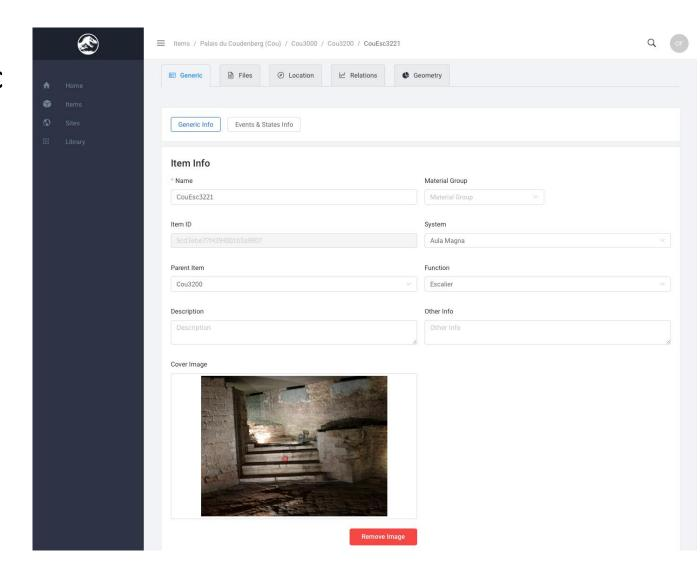




Training sessions / feedback

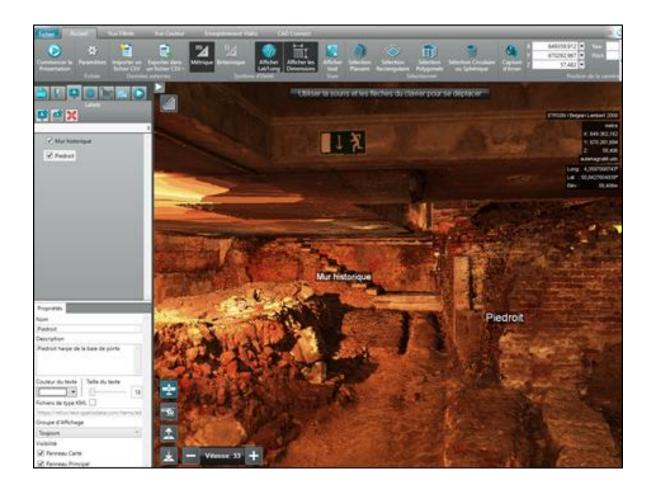


Semantic
 Interface





3D Interface










- Semantic Interface
- Point cloud Interface
- 3D data
- Other data
- Coudenberg IT issues



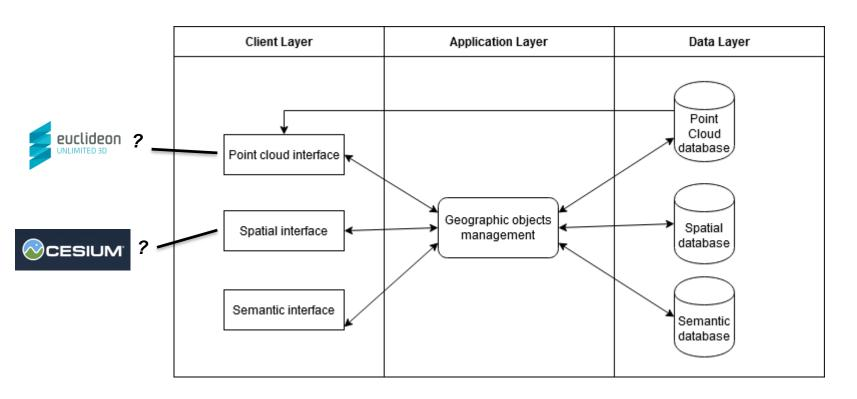


Phase 2 – started in May 2020 – on process...



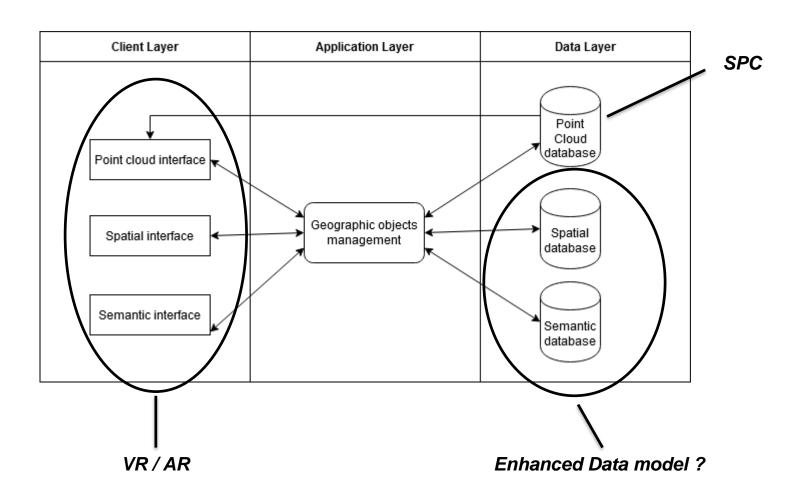


• IS – phase 2?



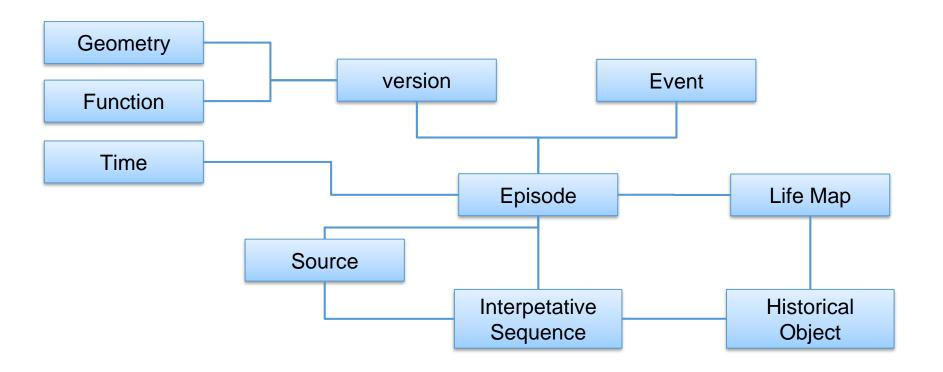


#### Future IS?





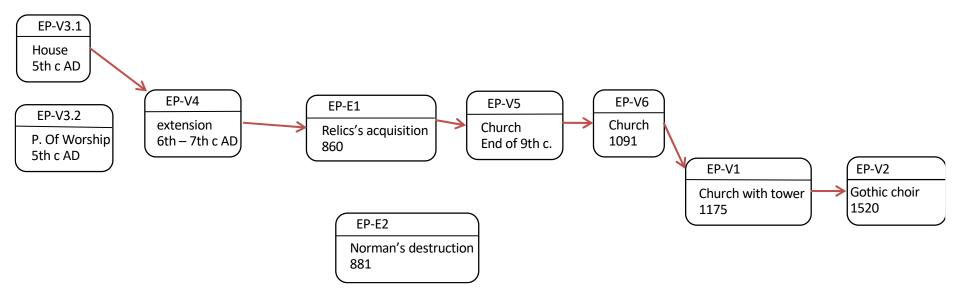
Enhanced CDM?



**MIDM – Muriel Van Ruymbeke** 

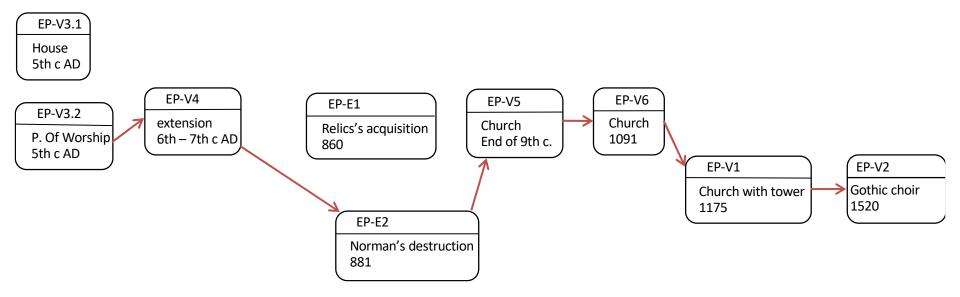


Interpretative sequence by author 1



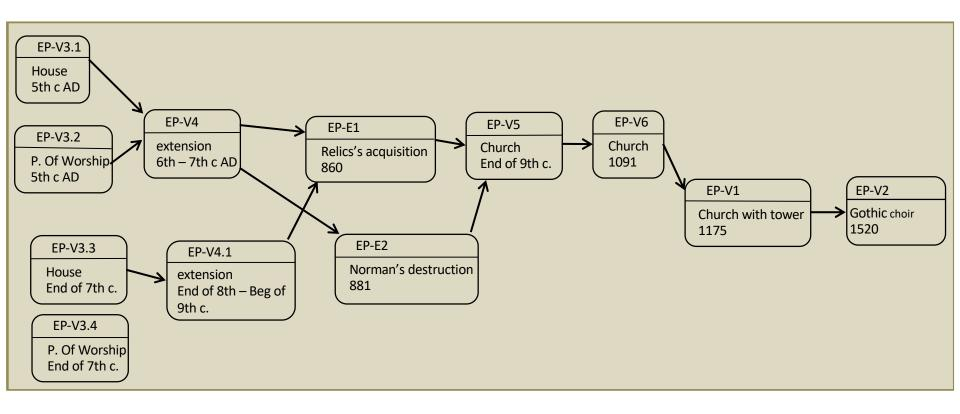


Interpretative sequence by author 2



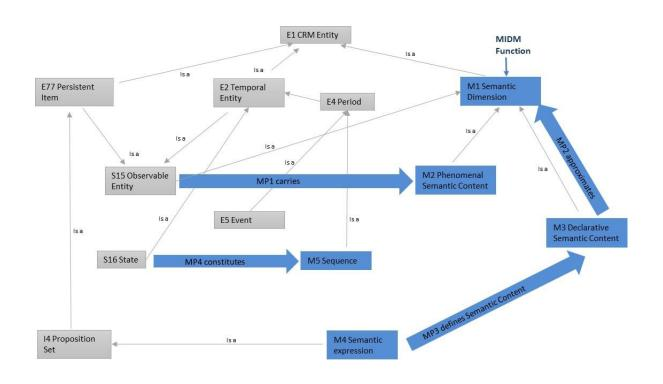


#### Life Map





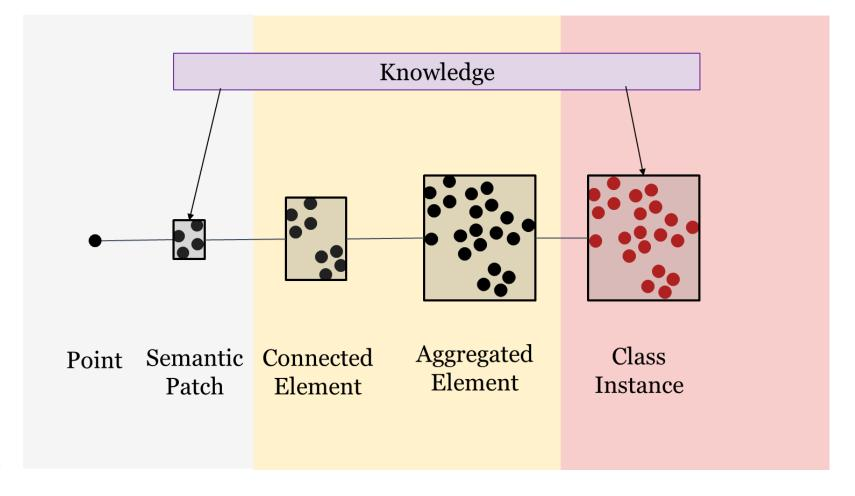
Enhanced CDM?



**MIDM** mapping to CIDOC CRM

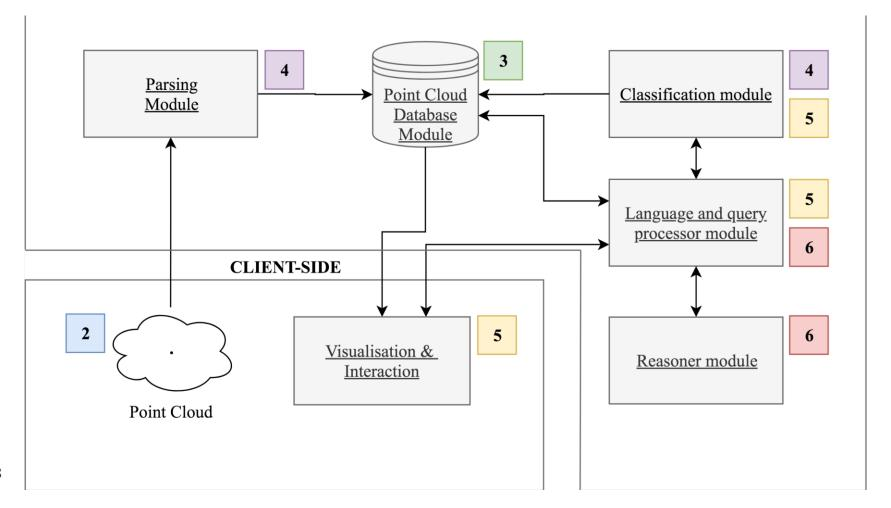


Smart Point Cloud (Florent Poux)



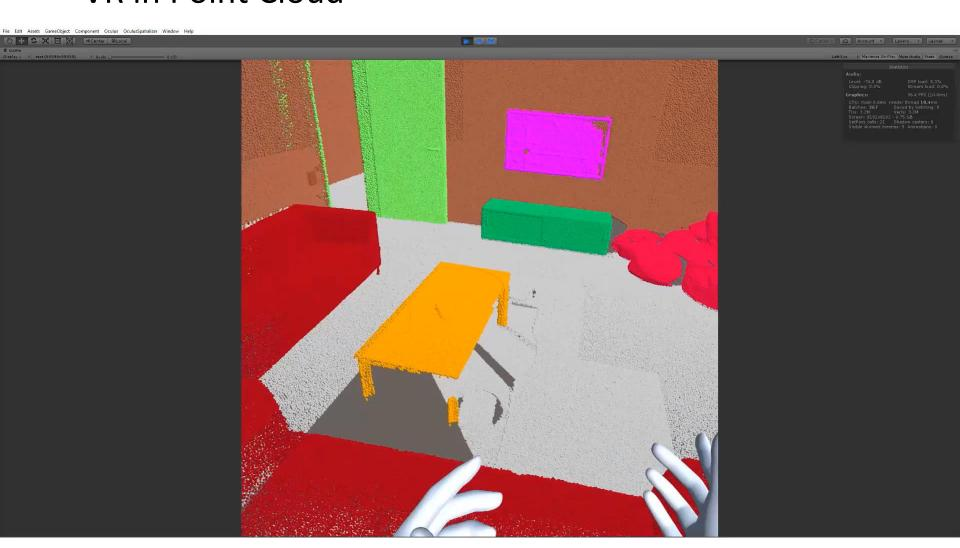


Smart Point Cloud (Florent Poux)





VR in Point Cloud



#### **Conclusions**



- High challenging project for a University lab
- → Real scale experience!
- « Collaborative » IS design approach
- → Requires interdisciplinarity
- Such IS needs to be open and maintainable
  - Fast growing acquisition techniques
  - Fast growing IT solutions
- Huge change of paradigm for Heritage experts

#### References



- Poux, F., Neuville, R., Van Wersch, L., Nys, G.-A., & Billen, R. (2017). 3D Point Clouds in Archaeology: Advances in Acquisition, Processing and Knowledge Integration Applied to Quasi-Planar Objects. Geosciences, 7(4), 96.
- Van Ruymbeke, M., Hallot, P., Nys, G.-A., & Billen, R. (2018). Implementation of multiple interpretation data model concepts in CIDOC CRM and compatible models. Virtual Archaeology Review, 9(19), 50-65.
- Poux, F., & Billen, R. (2019). Voxel-Based 3D Point Cloud Semantic
   Segmentation: Unsupervised Geometric and Relationship Featuring vs Deep
   Learning Methods. ISPRS International Journal of Geo-Information, 8(5), 213.

#### Forthcoming

- Marker-less mobile augmented reality application for massive 3D point clouds and semantics, KHARROUBI, Abderrazzaq; Billen, Roland; Poux, Florent
- HeBIS-PC An Heritage Building Information System based on Point Cloud Data







Prof. P. Hallot



Dr. P-H. Lefebvre



Dr. C. Dubois



Dr. F. Poux



Dr. J-P. Kasprzyk

### Thanks for your attention



Geomatics Unit 19 Allée du Six Août (B5A) | 4000 Liège geomatics.ulg.ac.be