

CAOURS 2010 SECT 2 C-18 NIV 4 A

Importance of using Geographic Information Systems for the extensive Middle Palaeolithic open air sites in northern France. The example of Caours (Somme, France)

Gwénaëlle Moreau¹ and Jean-Luc Locht^{2,3}

1: University of Liège (Ulg, Belgium), 2: Physical geography Laboratory (LGP, France),

3: National Institut of Preventive Achaeological Research, (Inrap, France)

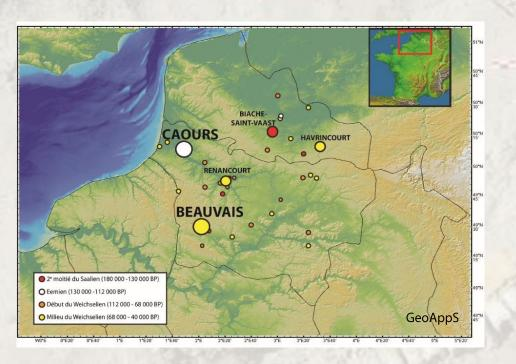




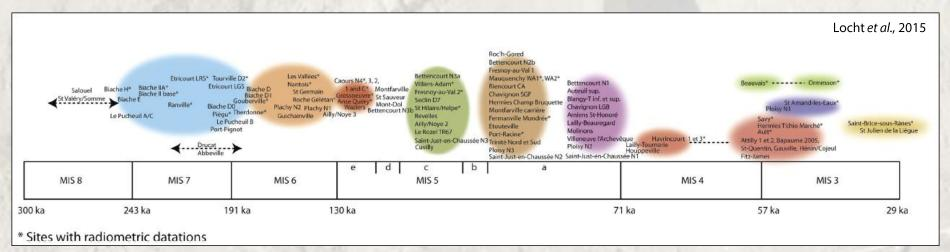





Middle Palaeolithic open air sites in northern France



- Exellent Chrostratigraphic framework
- Diffrent:
 - Biotopes
 - Cultures
 - Behaviours



Middle Palaeolithic open air sites in northern France



	Caours	Beauvais
Isotopique Stage	Eemian, 5e	Weichselian, 4
Climate	Interglacial	Glacial
Environment	Wooded	Steppe
Excavation Area	680 m ²	760 m ²
Number of archaeological levels well preserved	5	2
Number of faunal remains	12 152	1 325
Number of lithic artefact	2 780	13 283

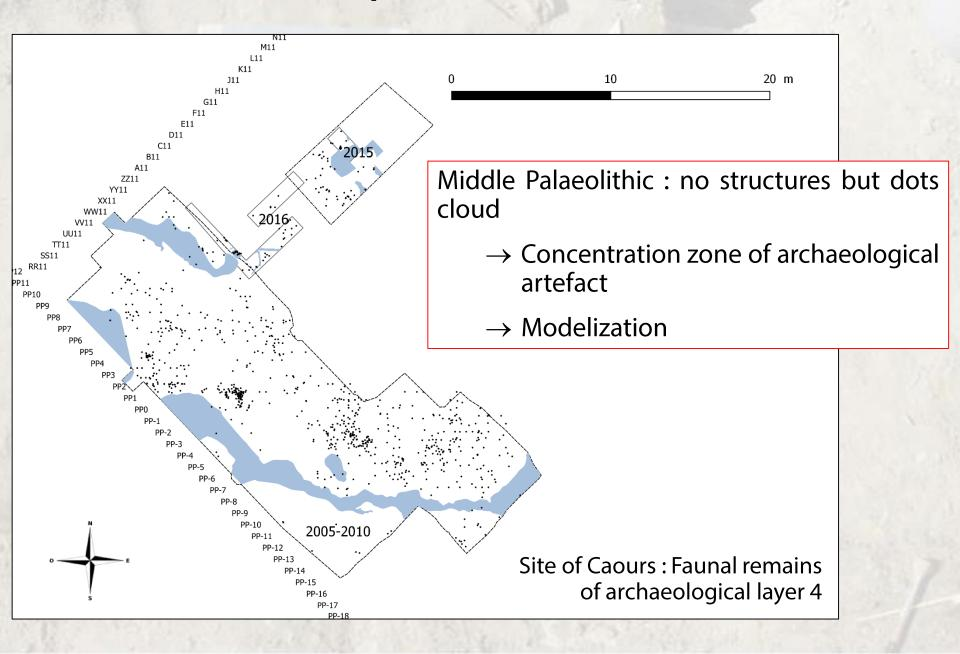
- > Exceptional preservation, superficies and faunal remains abundance:
 - Sedimention: calcareous, fine, quick
 - No alteration of layers



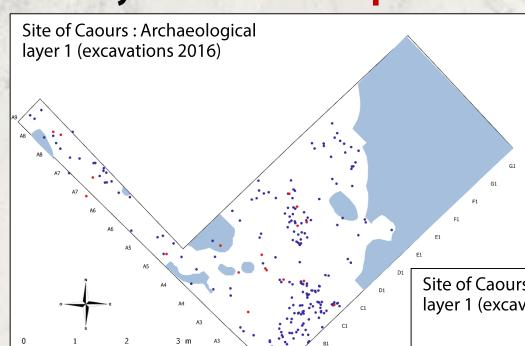
Antoine et al., 2006



Middle Palaeolithic open air sites in northern France

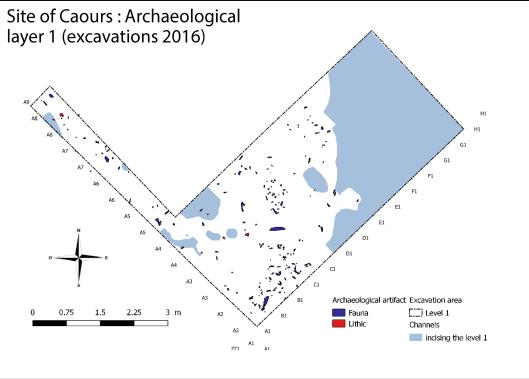


Activity area: different spatial data



Dots cloud VS Polygons

Quantity and density : problem of fracturation



Activity area: different spatial data

CAOURS 2010 SECT 2 C-18

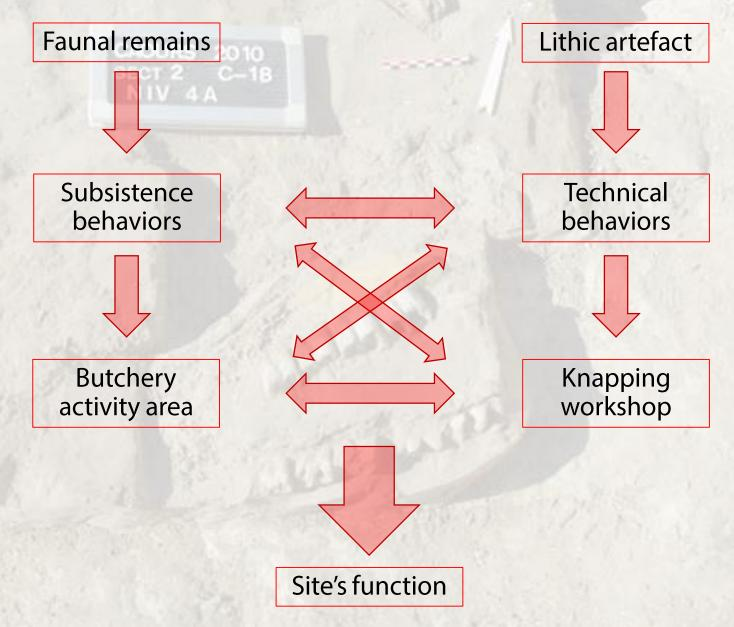


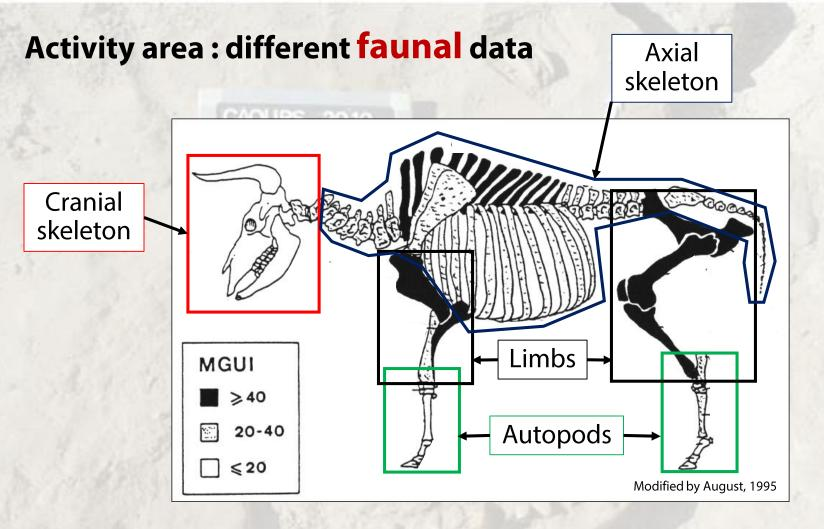


Bones combustion experiment (Hérisson et al., 2013)

- > problem of fracturation and combustion
- ➤ Absolute coordinates or not

Activity area: different archaeological data



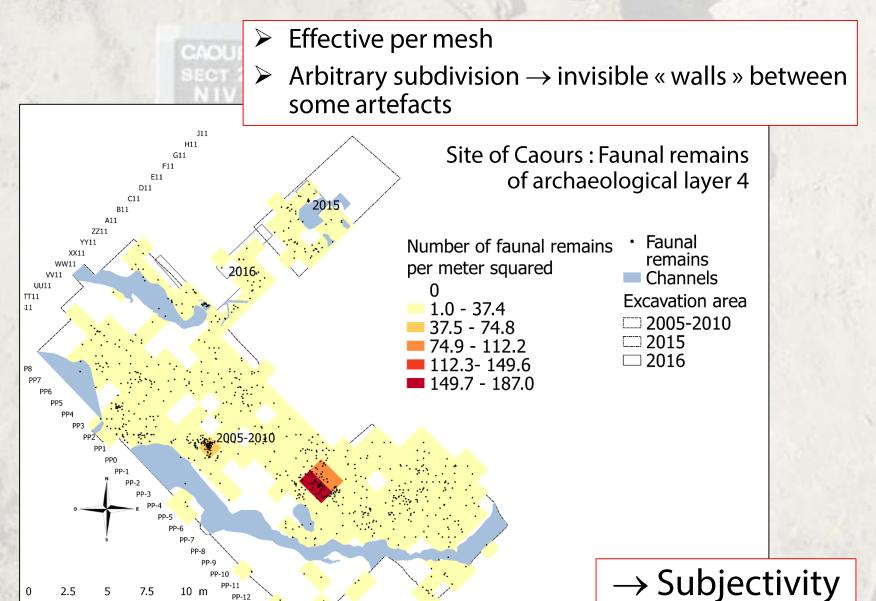


- Interpretative framework
- Food Utility Index
- Anatomical groups

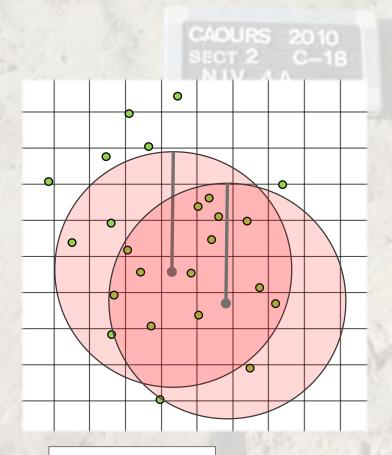


Specific butchery activity area

Activity area: Mesh analysis



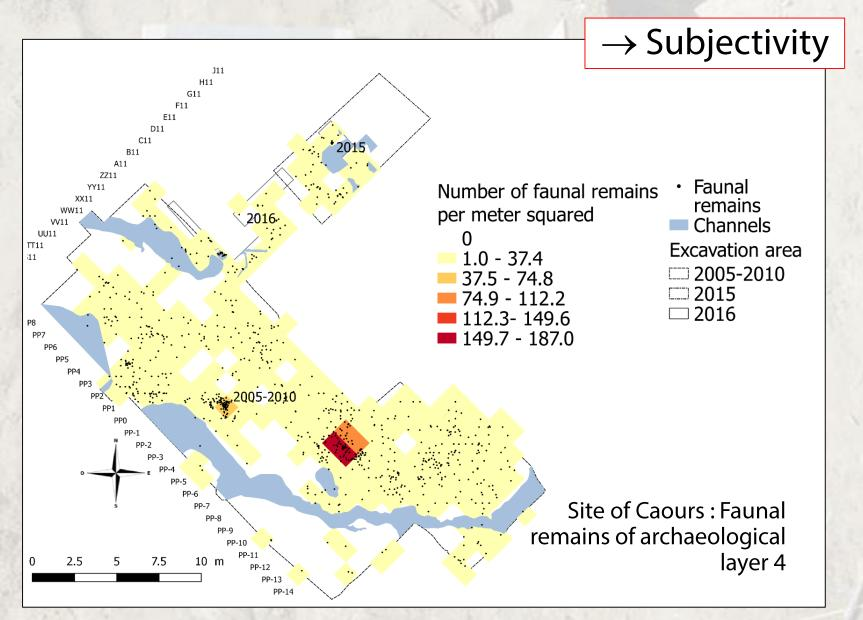
Activity area: Kernel Density estimation



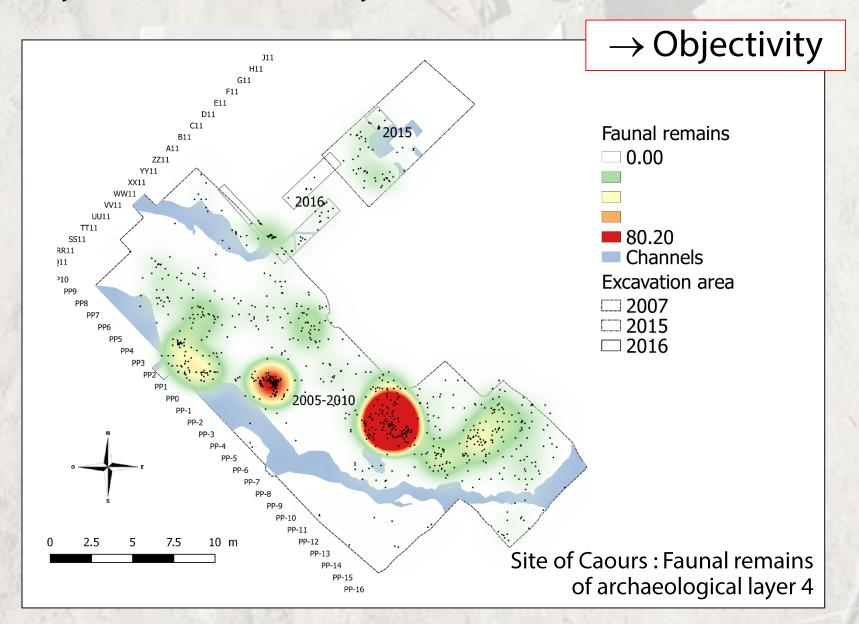
- Raster cell
- Artefact
- Bandwidth

- Quantitative method : density and distance between artifact
- Spatial relationship between artifact

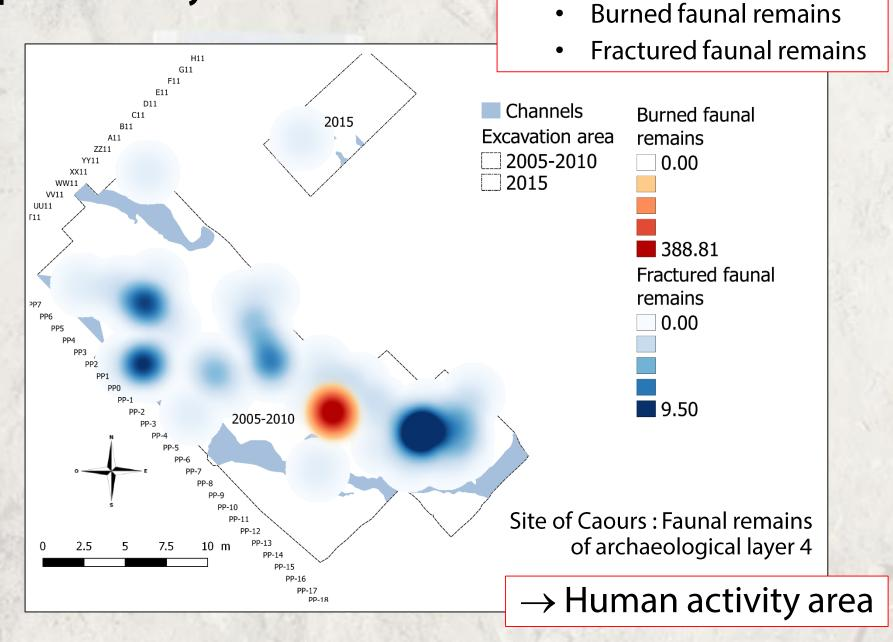
Activity area: Mesh analysis



Activity area: Kernel Density estimation

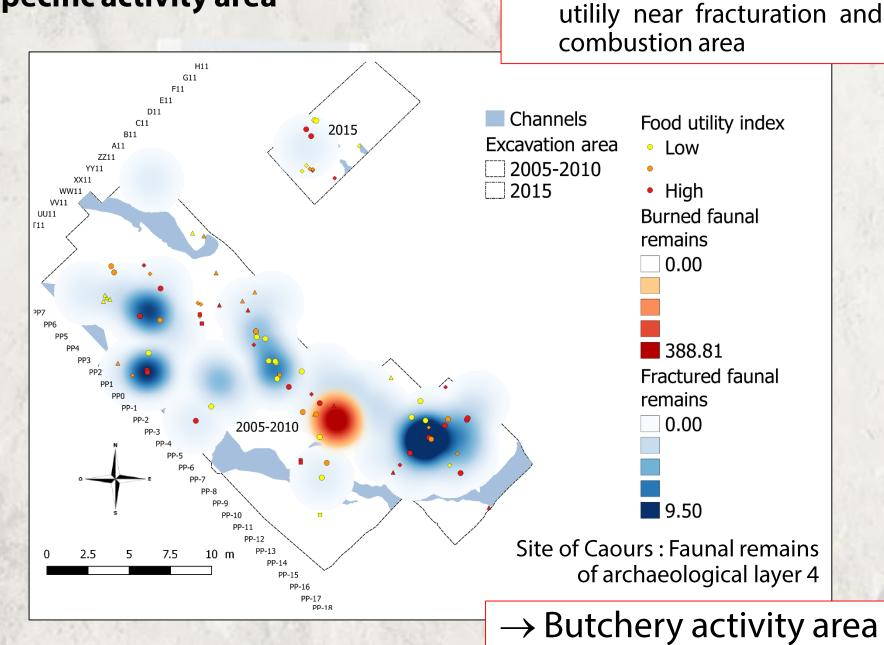


Specific activity area



Concentration zone of:

Specific activity area

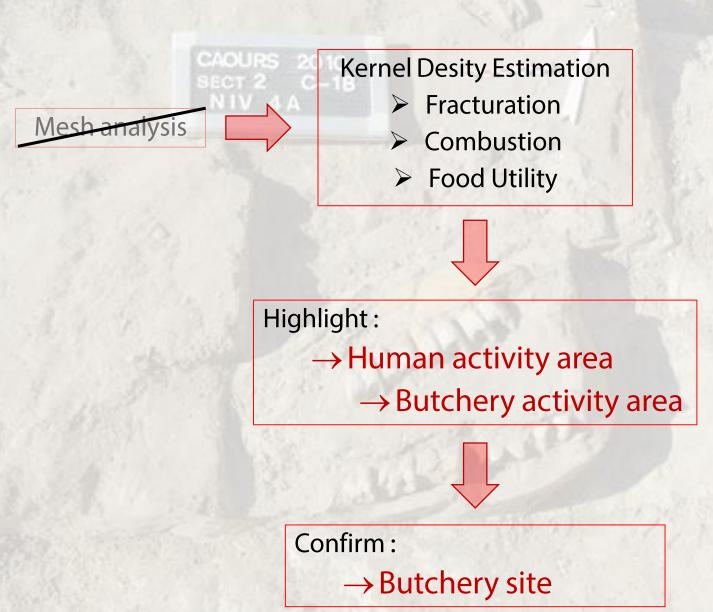


Remains with

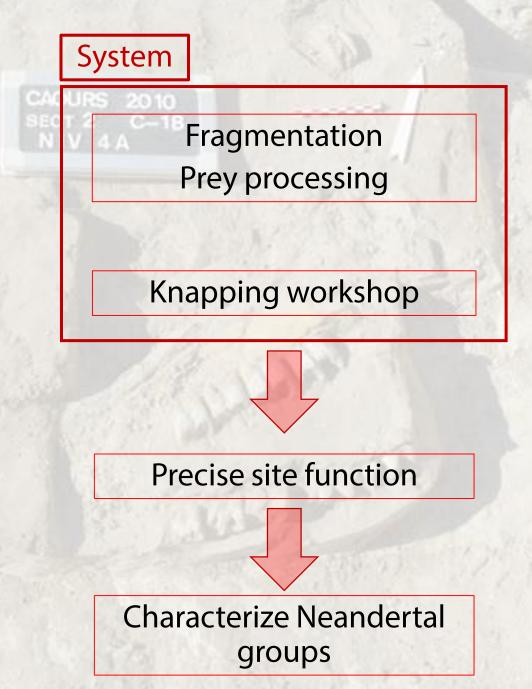
high

food

Conclusion



Future work



Thank you for your attention!



Thanks to Jean-Luc Locht, Marylène Patou-Mathis, Patrick Auguste et Noémie Sévêque for give us access to numerous data of this two sites.

Thanks to Jean-Paul Donnay, Yves Cornet, Caroline Fond et David Hérisson for their advices in the development of this spatial analysis protocol.